TEXAS 13

FORTY-TWO BEFORE YOU'RE THROUGH

exas is tailor-made for bucket lists. Covering some 268,000 square miles, the Lone Star State brims with interesting, exciting, historical, relaxing, and fun things to do and see. And considering Texas' environmental and cultural diversity, the state lends itself to customized personal inventories of sights to see, thrills to experience, and challenges to conquer.

Despite living in and traveling around Texas my entire life, I frequently encounter new additions to my Texas bucket list. At this rate, I'll need to live at least 100 years.

To mark *Texas Highways*' 42nd anniversary, we picked 42 of our favorites to create this quintessential Texas bucket list. If you keep your own tally, grab a pencil and get ready. If you don't, well, what are you waiting for? We just made it easy, with these 42 must-dos before you're through.

TEXT BY MELISSA GASKILL



FLOAT A HILL COUNTRY RIVER

In the heat of summer, nothing feels better than hopping into a big, inflatable tube and letting a cool river carry you away. I first experienced the time-honored tradition of "toobing" on the Llano River and later shared the fun with my children during regular trips down the scenic Frio River. In warm-weather months, multiple Frio River outfitters offer tube rentals and shuttle services for a variety of routes, many of them secluded. My favorite is the three-mile float through Garner State Park, beneath towering cypress trees, over limestone rapids, past gravel beaches, and through deep swimming holes. You can camp overnight and do it all over again next day.

The Medina River near Bandera offers another chilly, cypress-lined beauty of a float, typically lasting between 45 minutes and four hours—all without the crowds sometimes found on other rivers. Near Martindale, Don's Fish Camp rents tubes and runs a fleet of school buses ferrying tubers for three-hour floats on the pecan- and oak-shaded San Marcos River. And in the New Braunfels area, join the summer revelry on the Guadalupe River, home to multiple outfitters. Don't mess with Texas—pack out all your trash!





ROCK OUT AT AN AUSTIN CITY LIMITS TAPING

t Austin's 2,700-seat Moody Theater, banks of colored lights illuminate a stage jammed with musical instruments beneath the iconic, stylized rendering of the downtown Austin skyline. People pack the floor in front of the stage and fill rows of chairs as an animated buzz of anticipation fills the air. Welcome to Austin City Limits, the longest-running music series in American television. Austin

public television station KLRU-TV created the show in 1974, and today it broadcasts on dozens of stations across the country. Music fans who attended free tapings as college students now bring their grown children and even grandchildren to see performances from a diverse cast of artists, ranging from Willie Nelson (who performed on the show's pilot) and Asleep at the Wheel (above) to Leon Bridges and Pearl Jam.

While the broadcast is a special treat for music lovers, nothing compares to being here in person. The performances last two hours but are condensed to 57 minutes for the show, and the setting often brings out the best in performers.

You can't buy a ticket, though; sign up for the ticket lottery online (www.acltv.com) and keep your fingers crossed.

PADDLE CADDO LAKE

maze of sloughs, bayous, and ponds, Caddo Lake covers some 26,800 acres in northeast Texas, averaging about nine feet in depth. This swampy body of water straddles the Texas-Louisiana state line and forms the centerpiece of Caddo Lake State Park, located on Big Cypress Bayou.

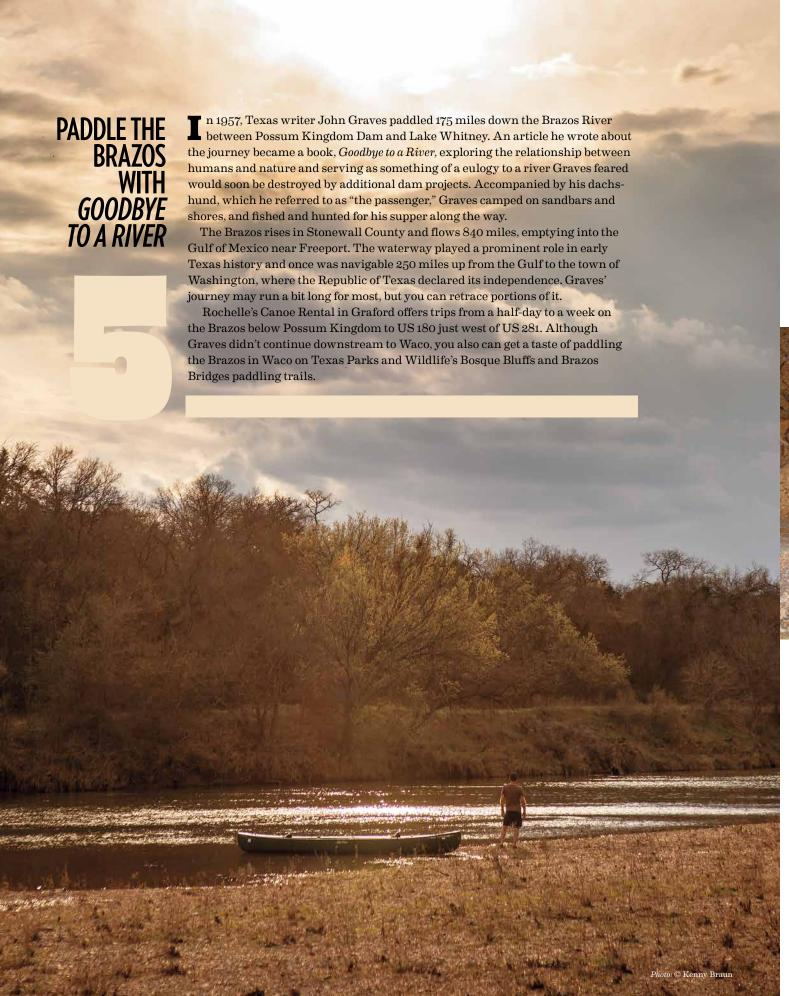
The park's headquarters offers canoe and kayak rentals year-round and provides access to several Texas Parks and Wildlife paddling trails. Explore another world in the park's quiet, tea-colored backwaters, stately bald cypress trees draped with Spanish moss, and floating lotus and lily pads.

Listen for the plop of turtles dropping into the water from their perches in the sun, and keep your eyes peeled for alligators, frogs, herons, kingfishers, and beaver. Bring along your fishing pole, too: The lake contains 71 species of fish, including crappie and bass. Remember that getting lost is a very real possibility—be sure to take a map and plenty of supplies, and pay attention to your surroundings.

Back on land, explore bottomland hardwood forests and upland forests of pine, oak, and hickory via almost three miles of trails. Watch for rare migratory birds such as red-eyed vireos, prothonotary warblers, and northern parulas.







BEHOLD THE ROCK ART OF THE LOWER PECOS CANYONLANDS

5

In southwest Texas, the Lower Pecos Canyon-lands—formed by the Rio Grande, Devils, and Pecos rivers—provide a shady haven on the fringe of the Chihuahuan Desert. Thousands of years ago, hunter-gatherers lived in shelters among the canyons and decorated the rock walls with colorful paintings that represented their art, symbolism, and lifeways.

More than 2,000 archeological sites have been recorded in the region, including about 300 Lower Pecos pictograph sites within a 90-mile radius of the juncture of the Pecos River and Rio Grande.

Amistad National Recreation Area is home to two public sites to view rock paintings—Panther Cave and Parida Cave. Take a boat about 10 miles by water from the Pecos River boat ramp to Panther Cave, which overlooks the Rio Grande near its juncture with Seminole Canyon. Visitors are rewarded with hundreds of images and a spectacular red panther-like figure that stretches 10 feet. You can also see Panther Cave from the opposite cliff of Seminole Canyon within Seminole Canyon State Park. The overlook is part of the 7.5-mile round-trip Canyon Rim Trail (bring binoculars).





FEAST ON BARBECUE IN LOCKHART



umans have matched food with fire for millennia, but the smoking of meat didn't achieve its highest potential until Texans set about perfecting the practice as barbecue. Resolutions from both the Texas House and Senate have declared the Central Texas town of Lockhart the official "Barbecue Capital of Texas." Taste for yourself at one of four famous establishments.

Black's BBQ, opened in 1932 and continuously owned by the same family longer than any 'cue joint in Texas, slow-smokes its meat over post oak with a simple rub. Nearby, the locally popular Chisholm Trail Barbecue's cafeteria-style selection includes fajitas in addition to smoked sausage, brisket, ribs, turkey, and chicken.

Kreuz's history is a bit more complicated: Charles Kreuz opened Kreuz Market on the town square in 1900. Employee Edgar "Smitty" Schmidt bought the business in 1948 and sold it to his sons Rick and Don in 1984. Rick moved the joint a few blocks north in 1999, taking along coals from the original pit. Pit boss Roy Perez smokes meat in the traditional German style, served with no sauce and no forks.

Meanwhile, Smitty's daughter, Nina Schmidt Sells, opened Smitty's Market in the original Kreuz Market building. Her son John Fullilove now keeps the tradition alive as pitmaster.

Photos by Will van Overbeek SEPTEMBER 2016 59



about 100 miles off the Texas coast. The Flower Garden Banks, which sit atop salt domes rising from the floor of the Gulf of Mexico, include three separate areas: East and West Flower Garden Banks, which are reef caps about 13 miles apart, and Stetson Bank, some 30 miles from the West bank. The ocean around the banks is 200 to 500 feet deep.

More than 20 species of hard coral form reefs populated by at least 280 species of fish including colorful wrasse, parrotfish, and trunkfish—along with spiny lobster, sea urchins, eels, sea turtles, sharks, and manta rays. In summer, giant but gentle whale sharks arrive to feed on plankton, sometimes in large groups, and hammerhead sharks school around the reefs in spring. Divers rave about the abundance and diversity of marine life, the water's deep-sea blue and incredible clarity, and the relative solitude.

Given the depth of the reefs, scuba diving is the only way to see them, and because of the distance from shore, a live-aboard dive boat is the best way to get there. Fling Charters out of Freeport has specialized in dive trips to the Flower Gardens for years.



SPRAY PAINT CADILLAC RANCH

👕 n the early 1970s, an artist group known as the Ant Farm approached eccentric Amarillo millionaire Stanley Marsh 3 about funding their idea—10 Cadillacs half-buried in a field. Marsh reportedly expressed concern that the installation would be perceived as junk rather than art, but he funded the project anyway. Cadillac Ranch, created in 1974, now ranks as one of Amarillo's biggest claims to fame.

The Cadillacs, including models from 1949 through 1964, are buried nose-down in a field, supposedly at the same angle as the Great Pyramid of Giza. People almost immediately began spray-painting the cars, which became part of the experience. Bring your own paint; the brighter the color, the better. Rumor has it the nearby Home Depot at Interstate 40 and Soncy Road sells more spray paint than any other location. Just remember the old adage: Don't, um, spray paint into the wind.

Cadillac Ranch is accessible at all times (no charge). Enter the field from the south access road of Interstate 40 just east of Arnot Road.

STRADDLE THE TEXARKANA STATE LINE

he circa-1933 Beaux Arts-style Federal Courthouse in Texarkana is the nation's second-most photographed, behind only the U.S. Supreme Court Building in Washington, D.C. Such fame results from its status as the only federal building in the nation straddling a state line, the one between Texas and Arkansas.

The federal government built the split courthouse intentionally, placing it in the center of State Line Avenue, which cuts north-south through Texarkana along the state boundary. In addition to two federal courts and various federal offices, the building houses the only post office in the country without a home state.

Want to be two places at once? Find the prominent sign marking the state line on Photographer's Island on the building's south side. Here, you can put one foot in Texas and the other in Arkansas, or your feet in one state and your head in the other, yourself in Texas and your spouse in Arkansas you get the idea.

Parking is readily available on the street around the area, with a variety of restaurants, museums, and other attractions nearby.




Photo: © Jesse Cancelmo SEPTEMBER 2016 61 Photo: © Kenny Braun; Illustration by Mark Matche


GLOW IN THE RIVER WALK'S HOLIDAY SPARKLE

uring the holidays, lights transform San Antonio's River Walk into a magical esplanade ideal for a festive stroll. More than 2,000 luminarias illuminate the sidewalk along the 2.5-mile downtown section of the River Walk from dusk to dawn during the first three weekends in December. Overhead, more than 100,000 lights twinkle from towering trees from the day after Thanksgiving until just past New

Beginning this year, says Paula Schechter of the Paseo del Rio Association, luminarias created with LED lights in waxed paper bags will replace the traditional Mexican Christmas lanterns made with candles nestled in sand inside paper bags. The electric versions will glow all night, rain or shine.

Amble among the lights or catch one of Rio San Antonio Cruises' river tour boats and enjoy the spectacle from the water. Available at five stations including the Shops at Rivercenter, the boats operate daily until at least 9 p.m. Cap the evening with a hot drink in one of the many restaurants and bars along the river.






SPOT THE WHOOPING CRANES

ou'll know it when you finally set your eyes on an endangered whooping crane. The tallest hird in North America at the control of the control crane. The tallest bird in North America at nearly five feet, whoopers have seven-foot wingspans, large snow-white bodies, distinctive jet-black wing tips and crescents, and red patches on their heads.

Your best chance to see these majestic whoopers is at Aransas National Wildlife Refuge, where they winter from mid-October through March. All the wild and captive whooping cranes alive in the world today, in fact, descended from 15 cranes that wintered here in Texas in 1941.

The birds fly 2,500 miles from their nesting grounds in northern Canada's Wood Buffalo National Park to the Texas coast, where they're nourished by blue crabs, wolfberries, crawfish, frogs, large insects, and acorns for their long trip back to Canada.

The refuge's Heron Flats Observation Deck provides a whooping crane vantage point. They also appear frequently at Goose Island State Park and the public road along St. Charles Bay in Rockport. Boat tours offer the best chance to see the birds up close, though. Guides in both Rockport and Port Aransas lead outings to see the birds.
















THE WYLER AERIAL TRAMWAY IN EL PASO

wiss-made, bright yellow gondolas board at an elevation of 4,692 feet in Franklin Mountains State Park and travel along a 2,600-foot-long steel cable to the top of Ranger Peak, elevation 5.632 feet. On the four-minute ride, the cars sway at a height of up to 240 feet above the ground and pass above 600 million years of geologic history, a variety of cacti, and wildlife such as mule deer.

You can see 7,000 square miles from the peak on a clear day, overlooking Texas, New Mexico, and Mexico all at once. The truly intrepid can hike to the peak instead.

The tramway opens Friday through Sunday and on major holidays.

GREASY-SPOON ENCHILADAS AT H&H CAR WASH

ince 1958, El Pasoans have chowed down on homemade Tex-Mex at H&H Car Wash, leaving with full stomachs and clean cars. Syrian immigrant Najib Haddad came up with the winning idea of combining a car wash with a café; his son Maynard now runs the establishment, and granddaughter Julie helps out. Order chicken enchiladas on Wednesday-chicken day-and cheese or beef on other days with homemade red sauce and an egg on top. On Fridays, you can get enchiladas with red or green sauce. H&H opens Monday through Saturday, 7 a.m.-3 p.m., at 701 E. Yandell Drive.

POLO ON THE PRAIRIE IN ALBANY

Then Mary Anne McCloud wanted to share her passion for the work done at MD Anderson Cancer Center in Houston, her sonin-law, Henry Musselman, suggested a polo tournament. Musselman built a polo field in a pasture on his family's Lazy 3 Ranch in Albany, and in 1986, Polo on the Prairie began. Amateur and professional players now come from all over the world for the annual April match.

No horse? No problem! Festivities also include barbecue, live music, and fireworks.

So far, the event has contributed nearly \$6 million to cancer research and patient programs at MD Anderson.

THE MYSTERIOUS MARFA LIGHTS

fter several unsuccessful earlier attempts, some years ago I took my two daughters to the Marfa Lights Viewing Area on US 90, nine miles east of town. Looking across the dark expanse of desert before us, I sputtered, "Someone built a house out there! Their porch lights ruin everything." Then it hit me—I had just joined the club, those lucky visitors who have seen these random, distant, moving spots of glowing red, blue, or white. Recorded sightings of the mysterious lights date to the 19th Century. Their source, indeed their very existence, remains contentious, but come judge for yourself.

THE LIGHTHOUSE AT PALO DURO CANYON

Palo Duro Canyon, the second-largest canyon in the United States, runs some 120 miles long, 20 miles wide, and 800 feet deep. Its walls reveal four geologic layers reaching back about 250 million years, exposed over time by the Red River's Prairie Dog Town Fork.

This park's most iconic sight, a shale and sandstone pinnacle called The Lighthouse, rises 310 feet, formed by uneven erosion rates of different rock layers.

The 2.72-mile Lighthouse Trail passes colorful rock formations and crosses arroyos, ending at the base of the pinnacle. The final leg requires some serious scrambling.

CUSTOM COWBOY BOOTS


exas citizenship practically requires a pair of cowboy boots, ideally custom-made. But ever-increasing demand means you need patience when ordering your custom pair.

Today's cowboy boots represent the refinement of 17th-Century English riding footwear. During the cattledrive era, Texas was home to some of the country's best-known bootmakers.


Custom bootmakers operate in every corner of the state, and costs vary widely. Expect to spend about an hour on a fitting, from measuring your feet to selecting leathers, colors, stitching style, heel, toe shape, and soles. Then you wait. It can take three months or longer for the bootmaker to complete your order. But it's worth the wait just ask anyone wearing a custom pair.













RAFT SANTA ELENA CANYON

ne of the best ways to experience Big Bend National Park's dramatic Santa Elena Canyon, a 17-mile gash in the massive Mesa de Anguila Mountains, is from the Rio Grande, the river that created it. Two-day trips with Big Bend River Tours in Terlingua include camping at the canyon mouth beneath never-ending stars after a hearty supper, then floating between canvon walls that tower 1,500 feet overhead and running a few rapids, including the short-butexciting Rock Slide. Outfitters provide gear and meals. Celebrate with margaritas at Terlingua's Starlight Theatre Restaurant and hit the hay at La Posada Milagro Guesthouse next door.

TWO-STEP IN LUCKENBACH

h, the Texas two-step; a simple yet engaging dance, easy to learn, but capable of complexity, depending on the dancer. And it fits, foot-in-boot, with most any country song.

A lot of two-stepping happens in Luckenbach, the tiny Hill Country town with a legendary eponymous dance hall. Established in 1849, the town was acquired by Texas characters Hondo Crouch, Guich Koock, and Kathy Morgan in 1971. In 1973, Jerry Jeff Walker recorded his album !Viva Terlingua! here. Four years later, Wavlon Jennings and Willie Nelson's song "Luckenbach, Texas (Back to the Basics of Love)" really put the hamlet on the map. The dance hall still hosts some of Texas' best musicians, and if you haven't two-stepped here, you haven't really two-stepped.

ENCHANTED ROCK SUNRISE

eep in the Texas Hill Country, Enchanted Rock's pink granite dome covers 640 acres and rises 425 feet. Its size, elevation, and location make it the perfect place to watch the sunrise. Get to the Summit Trail when it opens 30 minutes before daylight, climb about halfway up, circle around counterclockwise until you are facing east, and enjoy. You'll need to camp overnight at the park, and be sure to make note of sunrise times before you head out into the wilderness.

FEED GIRAFFES AT THE HOUSTON ZOO

he Houston Zoo's Masai giraffes show a keen interest in the fresh lettuce offered up by visitors. Some of the long-necked animals, native to the wild in Tanzania and Kenya, politely take the lettuce with their lips. Others reach out with their 20inch tongues, which can wrap around a morsel with ease. The zoo offers chances to feed the animals daily at 11 a.m. and 2 p.m., weather and giraffes permitting, from a shaded, giraffehead-high platform. Feeding only takes a few minutes, leaving time to explore the rest of the zoo. Tickets for giraffe feedings, available at the Feeding Platform kiosk, cost \$7.

THE SAGA LIGHT SHOW

S an Fernando Cathedral, built between 1738 and 1755, ranks as the oldest operating sanctuary in North America and anchors San Antonio's Main Plaza, one of only four colonial plazas remaining in the country. On certain nights, the cathedral's intricate façade becomes the canvas for San Antonio | The Saga, a 24-minute projection of artwork and music designed by French artist Xavier de Richemont. The installation tells the complex and remarkable history of this part of Texas in a series of swirling, cascading figures, symbols, and faces in vibrant colors. Scheduled to show through 2024, The Saga takes place at 9, 9:30, and 10 on Tuesday, Friday, Saturday, and Sunday nights.


THE STATE FAIR OF **TEXAS FERRIS WHEEL**

air Park in east Dallas has hosted the State Fair of Texas since 1905. When the Star Ferris Wheel debuted at the 1985 fair, it was the largest Ferris wheel in North America, and it still is the tallest in Texas. Hop into one of its 35 gondolas with up to five of your friends to enjoy a bird's-eye view of the State Fair and the downtown Dallas skyline from the ride's 212-foot peak-about 20 stories high. On clear days, you can see downtown Fort Worth, 40 miles away. At night, the wheel's red, white, and blue lights spin in a lovely Lone Star blur.













TAKE A SELFIE WITH PARIS' EIFFEL TOWER

exans have a way of making things their own—case in point, the Eiffel Tower in Paris. The boilermakers union at a local manufacturing plant built the tower in 1994, and four years later, a 10-foot-diameter, red cowbov hat was added.

The Paris tower stands 65 feet tall, located between this northeast Texas town's civic center and the Red River Valley Veteran's Memorial. Night is a great time for photos, when the tower lights up, or daytime when sunshine hits the tooled gold feather in the rim of the hat. Chances are that other tourists or friendly locals hanging around can snap a photo for you, or bring your friends and take a group picture.

BIG THICKET NATIONAL PRESERVE

orty miles of hiking trails explore the roughly 105 000 person of the roughly 105,000 acres of the Big Thicket National Preserve, a patchwork of protected land and water corridor units in southeast Texas. The preserve is home to 85 species of trees, 60 shrubs, 26 ferns, 20 orchids, four carnivorous plants, 185 species of birds, and 50 reptiles.

The 5.4-mile Woodlands Trail crosses Big Sandy Creek floodplain and a dense hardwood forest of sweet gum, oak, tupelo, and holly in low areas, with beech, magnolia, and pine higher up. The 1.5-mile Sundew Trail traverses wetland savannah, grasslands, and scattered pines—it's a great location to see wildflowers in season and carnivorous pitcher and sundew plants.

TEXAS MOTOR SPEEDWAY

ever wonder what it feels like to hurtle around a NASCAR track like the pros? The Team Texas High Performance Driving School at the Texas Motor Speedway in Fort Worth offers the chance to experience the thrill in actual racecars at speeds of up to 160 miles per hour. Ride-alongs start at \$125, and for prices starting at \$270, you can actually take the wheel for five laps.

If you'd rather stick to the bleachers or the infield, expect plenty of thrills in watching races, especially the NASCAR Sprint Cup Series events, held annually in April and November. The races reach speeds of up to 200 mph and routinely rank as the largest sporting events in Texas and among the largest single-day events in the country.

FALL FOLIAGE AT LOST MAPLES STATE PARK

his park contains a magnificent stand of Uvalde Bigtooth Maples that, given the right conditions, blazes brilliant red shades in fall. On the Maple Trail along the Sabinal River, the red leaves pop against limestone cliffs and pale green water. Maples also grow along the West and East trails, where walnut, sycamore, and oaks add splashes of orange and yellow.

Peak season generally falls within the first two weeks of November. Check the online foliage report, and if possible, visit on a weekday to avoid waits of two to three hours to get into the park.

PLAY 42

he first weekend in March, ■ Hallettsville hosts the Texas State Championship "42" Domino Tournament, with warm-up games Friday night and qualifying on Saturday morning, followed by the big game. Not ready for intense competition? Round up three buddies and play for fun. Two pairs of teams face off in this bidding game and attempt to win the most points using a standard 28-piece domino set. Legend has it that two Parker County boys, ages 12 and 14, invented the game in 1887 after catching trouble for playing cards, which was taboo in their strict Baptist community. The Texas House designated 42 Texas' official state domino game in 2011.

HEAR THE CHACHALACA'S SONG

alf the fun of looking for chachalacas is simply saying their name. In the United States, the olive-brown Plain chachalaca, named for its loud raucous call, lives only in the Lower Rio Grande Valley. And a great place to see (and hear) the birds is Bentsen-Rio Grande Valley State Park in Mission.

Located along major bird migration routes, the park has recorded sightings of more than 358 bird species, drawing birders from all over to see green jays, buff-bellied hummingbirds, great kiskadees, and Altamira orioles.

Chachalacas prefer thorny thickets, scrubland, and second-growth forest edges, where they feed on leaves, berries, and seeds. They fly only in short bursts so look for them running around on the ground and in the trees.











DR PEPPER FLOATS!

Celebrate this beloved Texas drink, invented by a Waco pharmacist in 1885, with a float made at the Dr Pepper Museum's soda fountain in Waco. The only ingredients: handmade Dr Pepper—including cane sugar syrup and carbonated water—and Blue Bell Homemade Vanilla ice cream.

THE SPOETZL **BREWERY**

he Spoetzl ■ Brewery, which opened in Shiner in 1909 to serve the local Bohemian settlers, crafts every drop of Shiner beer, all dozen varieties, from White Wing Belgian White to the popular Shiner Bock. Complimentary tours and refreshments—we'll drink to that!

SIXTH FLOOR MUSEUM

xplore the tumultuous 1960s, the life of John F. Kennedy, and one of the darkest days in Texas history at the Texas School Book Depository's Sixth Floor Museum in Dallas. On cell-phone narrated walking tours of Dealey Plaza, linger on the infamous grassy knoll.

THE SPECTACLE **OF BAT FLIGHTS**

n summer evenings, millions of Mexican freetailed bats emerge en masse from Texas caves for their nightly insect hunt. Catch this impressive sight at Austin's Congress Avenue bridge or one of Texas' many caverns from Devil's Sinkhole State Natural Area to Old Tunnel State Park.

THE TEXAS STATE CAPITOL

ur granite capur granditol in Austin rises about 15 feet higher than the one in Washington, D.C. Stand with pride beneath its central dome on terrazzo images of six flags that have flown over Texas. Daily guided tours (free) cover a remarkable breadth of Lone Star history.

THE MCDONALD

OBSERVATORY

ocated in the La Davis Mountains, home to some of the country's darkest skies, the University of Texas' McDonald Observatory stretches the boundaries of astronomical science and invites the public to explore with expert-guided star parties.

THE HOTTER'N HELL HUNDRED

he Hotter'N Hell Hundred in Wichita Falls, one of the country's oldest and largest cycling events, includes routes of 25, 50, 75, and 100 miles, plus a mountain bike race and trail run. Did we mention it's in August?

US 290 WINERIES

ore than 15 wineries line this Hill Country "wine road," with scenic tasting rooms, beautiful views, shady decks, grassy lawns, and even guest cottages. And of course, awardwinning wines. Book a limo and make a day of it!

CHILI-HEADS UNITE

very November, Terlingua celebrates this classic, spicy Texas dish with a championship chili cook-off, complete with live music plus salsa and margarita competitionsbut no beans. Come and get it.

CATCH AND EAT

The only thing better than landing a big, beautiful fish? Eating it—especially when a pro cooks it. Many coastal eateries will cook your catch, from Pier 19 in South Padre to Waterman's in Galveston. Buen provecho!



REMEMBER THE ALAMO! You thought we forgot?

No Texas bucket list would be complete without a nod to the Alamo, Texas' most enduring symbol of liberty. Walk these hallowed grounds—and you'll never forget either.